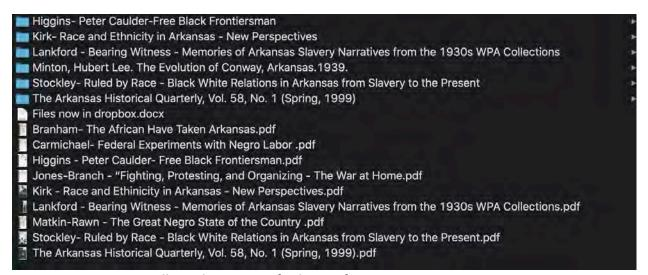
APPENDIX C.1 Conway, Arkansas



Collected resources for basis of Historic Context Survey



Windshield Survey - Former Beacon Tire

APPENDIX C.2 Conway, Arkansas – Former Lollie Bottoms plantation




Lollie Bottoms locations



Former location of African American School



Field is the former location of enslaved cabins and cemetery



Former location of the Lollie Bottoms store (other side of this tree)


Lollie Bottoms store was torn down and the wood was reused to build this structure



APPENDIX C.3 Conway, Arkansas – Oral History photos

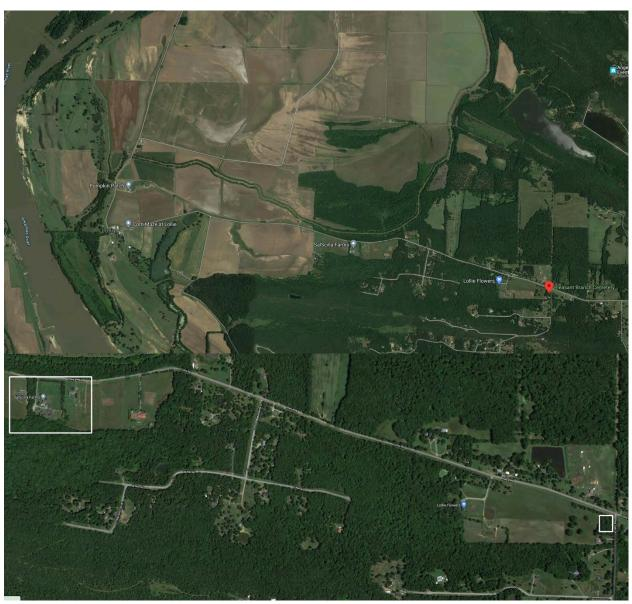


Oral history narrator Ms. Albessie Thompson with an African American architect Silas Owens building



James Brownley, oral history narrator

APPENDIX C.4 Conway, Arkansas – Lost African American Graveyard images




Location of cemetery in reference to former Lollie Bottoms Plantation and Salscilla Farms location













Stone grave markers









View from street



Tree with marker that caught my eye